# ŮŘĎÁŇÁ

#### DEPARTMENT OF COMMUNITY DEVELOPMENT SERVICES

Planning Division

#### memorandum

**TO:** Mayor Laurel Lunt Prussing

**FROM:** Elizabeth H. Tyler, FAICP

**DATE:** March 13, 2014

**SUBJECT:** Plan Case 2224-M-14: A request to rezone a parcel located north of Anthony Drive and

east of Willow Road from IN, Industrial to B-3, General Business.

# **Introduction and Background**

Rudolf A. Frasca, on behalf of Frasca Associates, has submitted a petition to rezone a parcel located north of Anthony Drive and east of Willow Road from IN, Industrial Zoning District to B-3, General Business Zoning District in order to allow for the expansion of a parking lot for an indoor soccer facility, as well as future expansion of the facility. The area to be rezoned is directly north of 2310 Willow Road and is currently being used for agricultural purposes. The parcel totals approximately 1.871 acres. It is currently part of a larger parcel that extends from the northern property line of 2310 Willow Road to the future extension of O'Brien Drive, between Willow Road and the western property line of O'Brien's Auto Park at 1111 O'Brien Drive. A subdivision application is simultaneously being processed for the larger property to split it into two parcels to enable the rezoning. In 2012, the applicant had a similar request for a final plat and rezoning in order to establish Soccer Planet on the property immediately south of the subject parcel. Since then, the business has become very successful and needs room for expansion. At their March 6, 2014 meeting, the Plan Commission voted six ayes to zero nays to forward the proposed rezoning to City Council with a recommendation for approval.

On December 17, 2001, a preliminary plat (Exhibit G) for this parcel was approved by the Urbana City Council. A final plat (Exhibit H) has now been submitted by the applicant. Per the Urbana Subdivision Ordinance and Land Development Code, because the final plat is in general conformance with the preliminary plat, it may be approved directly by the City Council without a recommendation from Plan Commission.

## Adjacent Land Uses, Zoning, and Comprehensive Plan Designations

The subject property has frontage on Willow Road north of Interstate 74. There is a mixture of zoning and land uses in the surrounding area, including industrial and regional business. The parcel to the west is zoned IN-1, Light Industrial/Office and is occupied by APL Engineered Materials. The property to the

north is zoned IN-1, Light Industrial/Office and is currently undeveloped. To the east, zoned B3, General Business, is O'Brien Auto Park. Just north of O'Brien Auto Park, also zoned B3, General Business, is Farm & Fleet. Immediately south is the Soccer Planet parcel, zoned B-3, General Business. Further south, zoned IN-1, Light Industrial/Office, is Brahler's Trucker Supply, and then Michelle's Bridal Shoppe, zoned B-3, General Business.

Following is a summary of zoning, existing land uses and Comprehensive Plan future land use designations for the subject site and surrounding property. Exhibits A, B and C further illustrate this.

Location	Zoning	Existing Land Use	Comprehensive Plan Future Land Use
Site	IN-1, Light Industrial/Office	Vacant, Agricultural Use	Regional Business
North	IN-1, Light Industrial/Office	Vacant, Agricultural Use	Regional Business
South	B-3, General Business	Indoor Recreation (Soccer Planet)	Regional Business
East	B-3, General Business	Auto Sales (O'Brien)	Regional Business
West	IN-1, Light Industrial/Office	Industrial (APL)	Regional Business

#### **Comprehensive Plan**

The 2005 Urbana Comprehensive Plan identifies the future land use for the subject site as well as the surrounding property as "Regional Business." The Comprehensive Plan defines "Regional Business" as follows:

Regional Business centers are intended to serve regional as well as local demand. Typically located in a high-visibility area that offers convenient access and parking. The intensity of development may range from large-scale "big box" uses to smaller-scale buildings supporting outlot business opportunities. Although Regional Business areas are typically oriented primarily to automobile traffic, their design should include adequate facilities for pedestrians, bicyclists and public transit.

Rezoning the subject property to B-3 is consistent with the designation of the site in the Comprehensive Plan as B-3 is the most appropriate zoning district for regional businesses. The following Comprehensive Plan Goals and Objectives also support the rezoning:

#### Goal 15.0 Encourage compact, contiguous and sustainable growth patterns.

**Objectives** 

18.1 Plan for new growth and development to be contiguous to existing development where possible in order to avoid "leapfrog" developments.

# Goal 25.0 Create additional commercial area to strengthen the city's tax base and service base.

**Objectives** 

- 25.2 Promote new commercial areas that are convenient to existing and future neighborhoods.
- 25.4 Find new locations for commercial uses and enhance existing locations so Urbana residents can fulfill their commercial and service needs locally.

#### Goal 31.0 Retain and expand existing businesses and industries.

**Objectives** 

31.1 Develop a systematic approach to business retention, expansion and attraction.

#### **Discussion**

The proposed rezoning would allow for the expansion of Soccer Planet, an indoor soccer facility that consists of a 24,000 square foot building including an indoor soccer field, a café, and a small retail shop. Soccer Planet plans to immediately expand their parking lot onto the western portion of the parcel to be rezoned. The remainder of the parcel will remain undeveloped for now, with planned addition of another soccer field in the future. Expanding the parking lot will accommodate Soccer Planet's growing customer base and ensure that guests do not park on adjacent streets. There will be a net gain of 26 parking spaces.

According to the Urbana Zoning Ordinance, the intent of the IN-1 Light Industrial/Office Zoning District is "to provide land for employment centers related to research and development, engineering and testing, office uses, warehousing, and limited manufacturing and industrial activities that will not have an adverse effect upon the district in which it is located." The intent of the B-3, General Business District, on the other hand, is "to provide areas for a range of commercial uses wider than that of B-1 Neighborhood Business but at a lower intensity than Central Business, meeting the general business needs of the City". Zoning Description Sheets for both the IN-1 and B-3 Zoning Districts are attached in Exhibit D. Since the subject property is in an area with businesses that serve the region, rezoning the subject property to B-3 would be consistent with the intent of the B-3 Zoning District. In addition, rezoning of the subject property would be consistent with the zoning of other commercial properties in the surrounding area including that of Soccer Planet, Michelle's Bridal Shoppe, O'Brien Auto Park, and Creative Thermal Solutions.

#### The La Salle Criteria

In the case of La Salle National Bank v. County of Cook (the "La Salle" case), the Illinois Supreme Court developed a list of factors that are paramount in evaluating the legal validity of a zoning classification for a particular property. Each of these factors will be discussed as they pertain to a comparison of the existing zoning with that proposed by the Petitioner.

1. The existing land uses and zoning of the nearby property.

This factor relates to the degree to which the existing and proposed zoning districts are compatible with existing land uses and land use regulations in the immediate area.

The subject site, zoned IN-1, Light Industrial/Office, is currently vacant and being used for agricultural purposes, which is allowed under the existing zoning but is not consistent with the intent of the Industrial zoning district. The petitioner is proposing to expand an existing adjacent parking lot for an indoor soccer facility onto a portion of the subject property, with the remainder of the parcel available for potential growth. The proposed zoning district would be consistent with the proposed use.

Nearby businesses include Soccer Planet, Brahler's Truckers Supply, Creative Thermal Solutions, O'Brien Auto Park, Michelle's Bridal Shoppe, and Farm & Fleet. These businesses serve the region, and

are appropriately located adjacent to Interstate 74. The proposed zoning district would be consistent with these nearby uses.

2. The extent to which property values are diminished by the restrictions of the ordinance.

This is the difference in the value of the property as IN-1 and the value it would have if it were rezoned to B-3, General Business.

Under the current zoning, a soccer facility would not be allowed, as *Private Indoor Recreational Development* is not an allowed use in IN-1, Light Industrial/Office. It is assumed that the proposed rezoning would increase the value of the property as it would allow for future expansion of the soccer facility if rezoned to B-3, General Business. In addition, the proposed rezoning would be consistent with the Comprehensive Plan.

It should be noted that City Planning Division staff are not qualified as professional appraisers and that a professional appraiser has not been consulted regarding the impact of zoning on the value of the property. Therefore, any discussion pertaining to specific property values should be considered speculative.

- 3. The extent to which the ordinance promotes the health, safety, morals or general welfare of the public. (see No. 4 below)
- 4. The relative gain to the public as compared to the hardship imposed on the individual property owner.

Questions 3 and 4 apply to the current zoning restrictions: do the restrictions promote the public welfare in some significant way so as to offset any hardship imposed on the property owner by the restrictions?

The rezoning of the property should not jeopardize the health, safety, morals or general welfare of the public. Rezoning the subject property will allow for expansion of a parking lot for a private indoor recreational facility that serves the community as well as the region. The indoor soccer facility is a type of business envisioned for the area in the Comprehensive Plan designation of Regional Business. Should the rezoning be denied, there would be no relative gain to the public.

5. The suitability of the subject property for the zoned purposes.

The issue here is whether there are certain features of the property which favor the type and intensity of uses permitted in either the current or the proposed zoning district.

The subject property is well suited for the B-3 Zoning District and it is located in one of the City's TIF districts and Enterprise Zone, which encourages business expansion. The B-3 Zoning District is consistent with the Regional Business land use designation for the area in the Comprehensive Plan. In addition, the subject property is located adjacent to an Interstate and provides high visibility for businesses. The area is well served by utilities.

6. The length of time the property has been vacant as zoned, considered in the context of land development, in the area, in the vicinity of the subject property.

Another test of the validity of the current zoning district is whether it can be shown that the property has remained vacant for a significant period of time because of restrictions in that zoning district.

There is no evidence that the lot has remained vacant for any period of time due to its current zoning designation.

# **Summary of Findings**

- 1. The applicant has submitted a petition to amend the Urbana Zoning Map for the subject property from IN-1, Light Industrial/Office to B-3, General Business in order to allow the expansion of a parking lot serving an indoor soccer facility and possible future expansion of the facility.
- 2. The subject property is currently designated by the 2005 Urbana Comprehensive Plan as Regional Business.
- 3. The subject property is currently zoned IN-1, Light Industrial/Office.
- 4. The proposed zoning map amendment to B-3, General Business would be consistent with the proposed land use and with the commercial uses and zoning in the surrounding area.
- 5. The proposed zoning map amendment is consistent with the 2005 Urbana Comprehensive Plan.
- 6. The proposed zoning map amendment generally meets the LaSalle Case criteria.

# **Options**

The Urbana City Council has the following options regarding Plan Case 2224-M-14:

- 1. Approve the proposed rezoning.
- 2. Deny the proposed rezoning.

#### Recommendation

At their March 6, 2014 meeting, the Plan Commission voted six ayes to zero nays to forward Case No. 2224-M-14 to the City Council with a recommendation for **APPROVAL**.

Attachments: Exhibit A: Location and Existing Land Use Map

Exhibit B: Existing Zoning Map
Exhibit C: Future Land Use Map
Exhibit D: Zoning Description Sheets

Exhibit E: Petition for Zoning Map Amendment

Exhibit F: Soccer Planet proposed parking expansion site plan
Exhibit G: Preliminary Plat
Exhibit H: Final Plat

CC: Rudolf Frasca, <u>tfrasca@frasca.com</u>

Graham Berry, Soccer Planet

#### ORDINANCE NO. 2014-03-029

#### AN ORDINANCE AMENDING THE ZONING MAP OF THE CITY OF URBANA, ILLINOIS

(Rezoning of a 1.87-acre parcel located north of Anthony Drive and east of Willow Road from IN-1, Light Industrial/Office, to B-3, General Business

- Plan Case 2224-M-14 / Soccer Planet)

WHEREAS, Rudolf A Frasca, on behalf of Frasca Associates, has petitioned the City for a Zoning Map Amendment to rezone a 1.871-acre parcel located north of Anthony Drive and east of Willow Road from IN-1, Light Industrial/Office, to B-3, General Business; and

WHEREAS, after due publication, a public hearing was held by the Urbana Plan Commission on March 6, 2014 concerning the petition filed in Plan Case No. 2224-M-14; and

WHEREAS, the requested rezoning is consistent with the goals, objectives, and generalized land use designations of the City of Urbana 2005 Comprehensive Plan; and

WHEREAS, the requested rezoning is consistent with the La Salle case criteria; and

WHEREAS, the Urbana Plan Commission voted six ayes and zero nays to forward the case to the Urbana City Council with a recommendation of approval of the request to rezone the property herein described below from IN-1, Light Industrial/Office, to B-3, General Business; and

WHEREAS, the findings of the Plan Commission indicate that approval of the rezoning request would promote the general health, safety, morals, and general welfare of the public.

NOW, THEREFORE, BE IT ORDAINED BY THE CITY COUNCIL OF THE CITY OF URBANA, ILLINOIS, as follows:

<u>Section 1.</u> The Official Zoning Map of Urbana, Illinois, is herewith and hereby amended to change the zoning classification of the following described properties from IN, Industrial District, to B-3, General Business District.

The subject property is more accurately described as follows:

#### LEGAL DESCRIPTION:

PART OF THE NORTHWEST QUARTER, SECTION 4, TOWNSHIP 19 NORTH, RANGE 9 EAST, THIRD P.M., CITY OF URBANA, CHAMPAIGN COUNTY, ILLINOIS, MORE PARTICULARLY DESCRIBED AS FOLLOWS:

COMMENCING AT THE NORTHWEST CORNER OF SECTION 4, TOWNSHIP 19 NORTH, RANGE 9 EAST, THIRD P.M; THENCE SOUTH 00 DEGREES 43 MINUTES 08 SECONDS EAST ALONG THE WEST LINE OF THE NORTHWEST QUADRANT OF SAID SECTION 4 A DISTANCE OF 1602.98 FEET TO THE POINT OF BEGINNING; THENCE NORTH 89 DEGREES 36 MINUTES 03 SECONDS EAST FOR A DISTANCE OF 621.28 FEET TO THE WEST LINE OF OUTLOT A OF O'BRIEN SUBDIVISION NO. 1 AS RECORDED AS DOCUMENT NO. 2004R36644 IN THE RECORDS OF THE CHAMPAIGN COUNTY, ILLINOIS RECORDER'S OFFICE; THENCE SOUTH 00 DEGREES 44 MINUTES 11 SECONDS EAST ALONG SAID WEST LINE OF OUTLOT A OF O'BRIEN SUBDIVISION NO. 1 A DISTANCE OF 140.22 FEET TO THE NORTHEAST CORNER OF LOT 101 OF SOCCER PLANET SUBDIVISION AS RECORDED AS DOCUMENT NO. 2011R08386 IN THE RECORDS OF THE CHAMPAIGN COUNTY, ILLINOIS RECORDER'S OFFICE; THENCE SOUTH 89 DEGREES 36 MINUTES 03 SECONDS WEST ALONG OF SAID SOCCER PLANET SUBDIVISION FOR A DISTANCE OF 621.32 FEET TO SAID WEST LINE OF THE NORTHWEST QUADRANT OF SECTION 4; THENCE NORTH 00 DEGREES 43 MINUTES 08 SECONDS WEST ALONG SAID WEST LINE OF THE NORTHWEST OUARTER OF SECTION 4 FOR A DISTANCE OF 140.22 FEET TO THE POINT OF BEGINNING, CONTAINING 2.00 ACRES MORE OR LESS.

ᅜᅑ	1	T. 1	$\neg$	п	٠
ĽХ	C.	ы.	$_{\rm P}$	Ľ.	,

THE WESTERLY 40.00 FEET OF EVEN AND EQUAL WIDTH THEREOF.

Section 2. The City Clerk is directed to publish this Ordinance in pamphlet form by authority of the corporate authorities. This Ordinance shall be in full force and effect from and after its passage and publication in accordance with the terms of Chapter 65, Section 1-2-4 of the Illinois Compiled Statutes (65 ILCS 5/1-2-4).

PASSED by the City Council this \_\_\_\_\_ day of \_\_\_\_\_, \_\_\_\_.

ABSTAINS:

Phyllis D. Clark, City Clerk

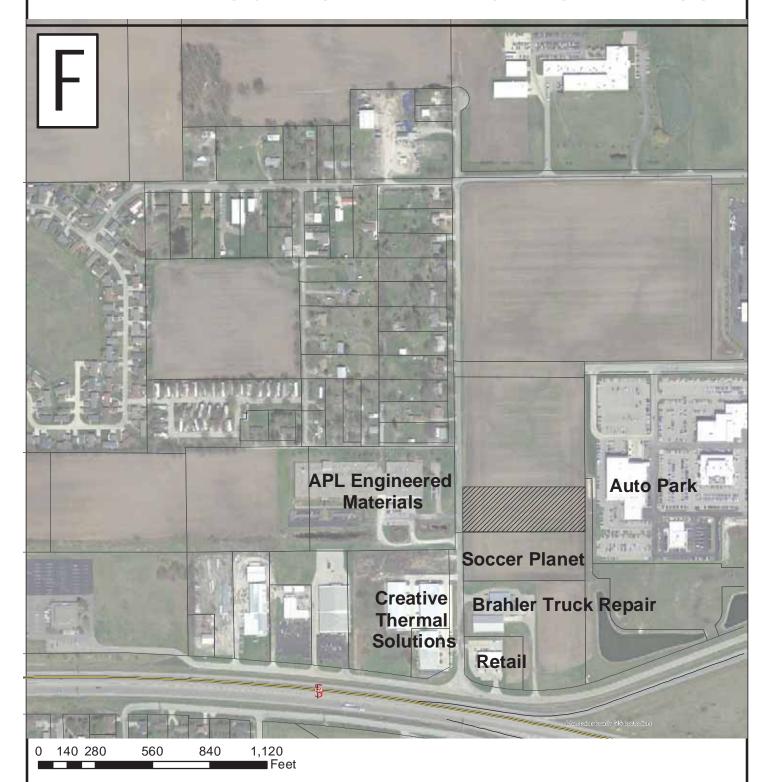
APPROVED by the Mayor this \_\_\_\_\_, day of \_\_\_\_\_, \_\_\_\_,

Laurel Lunt Prussing, Mayor

## CERTIFICATE OF PUBLICATION IN PAMPHLET FORM

I, Phyllis D. Clark, certify that I am the duly elected and acting Municipart $oldsymbol{ iny}$
Clerk of the City of Urbana, Champaign County, Illinois. I certify that
the day of,, the corporate authorities of the Ci
of Urbana passed and approved Ordinance No, entitled: ".
ORDINANCE AMENDING THE ZONING MAP OF THE CITY OF URBANA, ILLINOIS (Rezoni
of a 1.87-acre parcel located north of Anthony Drive and east of Willow Ro
from IN-1, Light Industrial/Office, to B-3, General Business - Plan Ca
2224-M-14 / Soccer Planet), which provided by its terms that it should
published in pamphlet form. The pamphlet form of Ordinance ${ m N}_{ m c}$
was prepared, and a copy of such Ordinance was posted in the
Urbana City Building commencing on the day of
, and continuing for at least ten (10) days thereafter. Copies of su
Ordinance were also available for public inspection upon request at t
Office of the City Clerk.
DATED at Urbana, Illinois, this day of,,,
(SEAL)
Phyllis D. Clark, City Clerk

# **EXHIBIT A: LOCATION AND EXISTING LAND USE**





Case: 2224-M-14

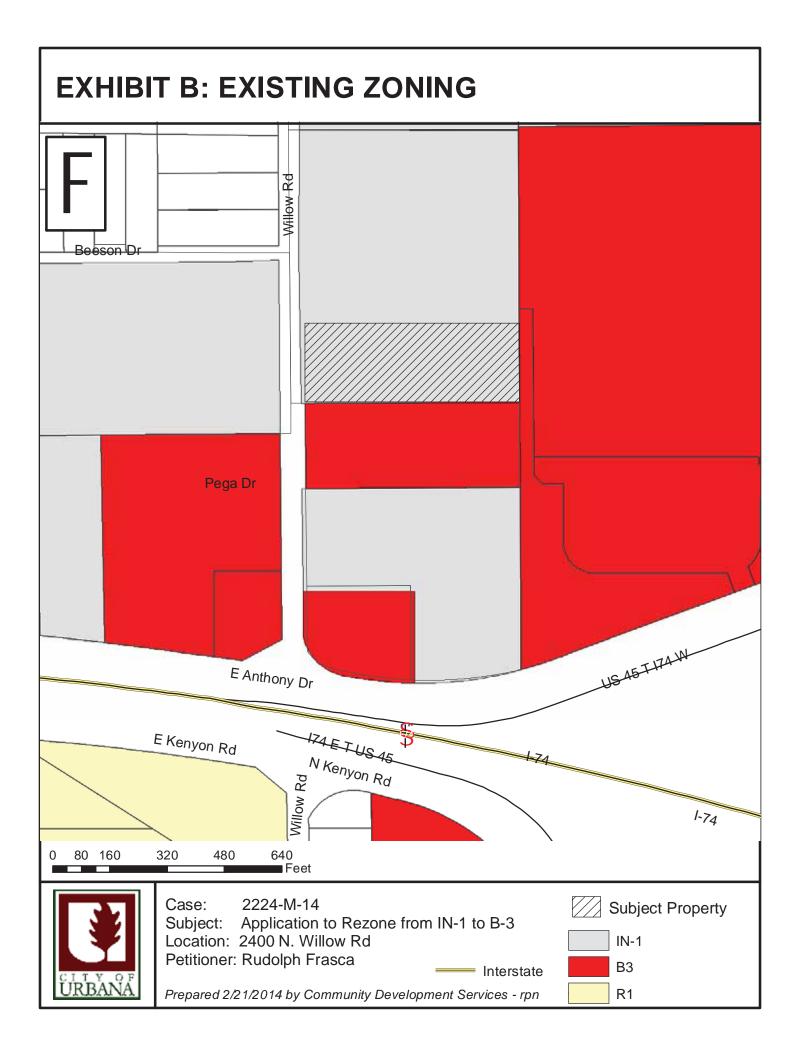
Subject: Application to Rezone from IN-1 to B-3

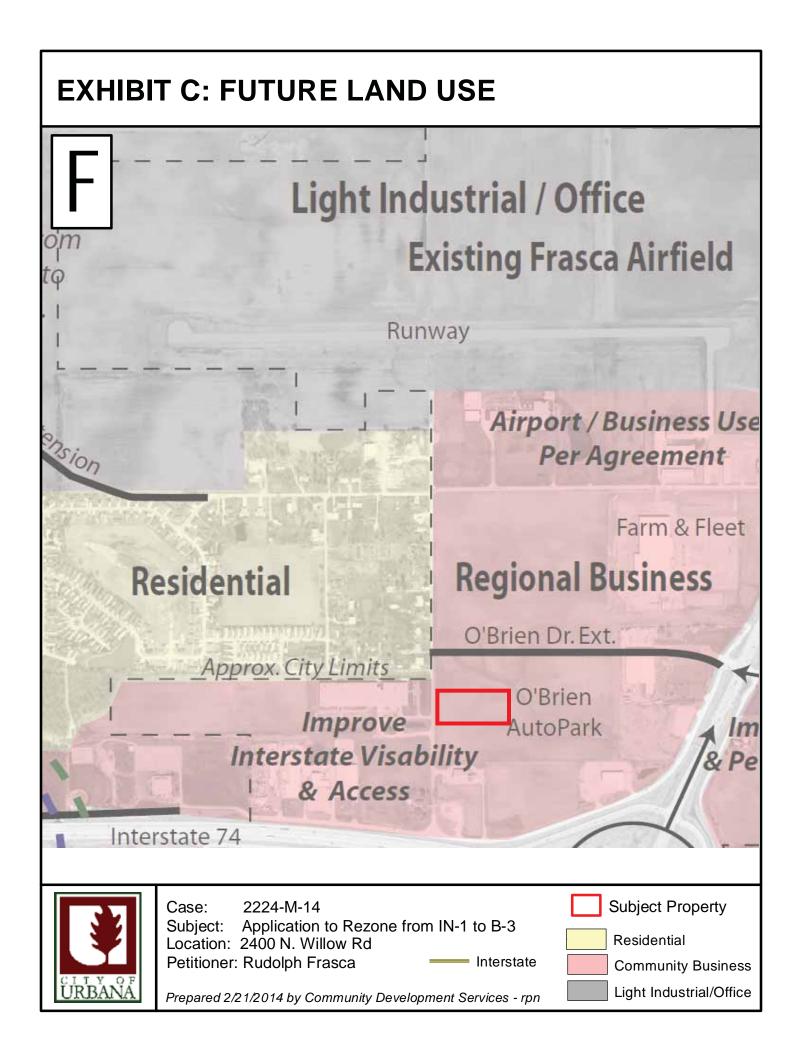
Location: 2400 N. Willow Rd
Petitioner: Rudolph Frasca —— Interstate

Prepared 2/21/2014 by Community Development Services - rpn



Subject Property







# IN-1 – LIGHT INDUSTRIAL/OFFICE DISTRICT

## **ZONING DESCRIPTION SHEET**

According to Section IV-2 of the Zoning Ordinance, the purpose and intent of the IN-1 Zoning District is as follows:

"The *IN-1, Light Industrial/Office District* is intended to provide land for employment centers related to research and development, engineering and testing, office uses, warehousing, and limited manufacturing and industrial activities that will not have an adverse effect upon the district in which it is located. In addition, some low intensity commercial uses may be permitted in this district to provide convenient goods and services for employees and patrons in the zoning district. Higher intensity commercial uses are generally prohibited. Low intensity industrial uses are permitted by right or as a special use, depending on the attributes of the proposed land use."

Following is a list of the Permitted Uses, Special Uses, Planned Unit Development Uses and Conditional Uses in the IN District. Permitted Uses are allowed by right. Special Uses and Planned Unit Development Uses must be approved by the City Council. Conditional Uses must be approved by the Zoning Board of Appeals.

#### **PERMITTED USES:**

#### **Agriculture**

Agriculture, Cropping
Farm Chemicals and Fertilizer Sales Including
Incidental Storage and Mixing of Blending
Fertilizer
Farm Equipment Sales and Service

#### **Business - Food Sales and Services**

Convenience Store Wholesale Produce Terminal

#### <u>Business - Miscellaneous</u> Aviation Sales, Service or Storage

Contractor Shop and Show Room (Carpentry, Electrical, Exterminating, Upholstery, Sign Painting, and Other Home Improvement Shops)
Kennel
Lawn Care and Landscaping Service
Lumber Yard
Mail Order Business
Radio or TV Studio
Shopping Center – Convenience
Self-Storage Facility
Warehouse
Wholesale Business
Veterinary Hospital – Small Animal

#### **Business - Personal Services**

Ambulance Service Barber/Beauty Shop Dry Cleaning or Laundry Establishment Health Club/Fitness Laundry and/or Dry Cleaning Pickup Medical Carrier Service

#### **Business - Professional and Financial Services**

Bank/Savings and Loan Association Check Cashing Service Copy and Printing Service Express Package Delivery Distribution Center Packaging/Mailing Service Professional and Business Office Vocational, Trade or Business School

#### **Business - Retail Trade**

Building Materials Sales (All Indoor Excluding
Concrete or Asphalt Mixing)
Florist
Hardware Store
Heat, Ventilating, and Air Conditioning Sales and
Services
Office Supplies/Equipment Sales and Service
Photographic Studio and Equipment Sales and
Service

#### **Business - Transportation**

Motor Bus Station Truck Terminal/ Truck Wash Taxi Service

#### **Business - Vehicular Sales and Services**

Automobile, Truck, Trailer or Boat Sales Automobile/ Truck Repair Car Wash Gasoline Station

#### PERMITTED USES CONTINUED:

#### **Industrial**

Bookbinding

Confectionery Products Manufacturing and Packaging

Electronics and Related Accessories-Applied Research and Limited Manufacturing

Engineering, Laboratory, Scientific and Research Instruments Manufacturing

Household and Office Furniture Manufacturing Light Assembly Manufacturing (50,000 gross square feet or less)

Office and Artists Materials Manufacturing (Except Paints, Inks, Dyes and Similar Products)

Printing and Publishing Plants for Newspapers, Periodicals, Books, Stationery, and Commercial Printing

Theoretical and Applied Research, Development and Prototype Light Manufacturing of the following: Drugs, Chemicals, Food Products, Rubber and Petroleum Products, Light Fabricated Metal Products, Electrical Products, Physical and Aerospace Sciences, Wood and Wood Products, Non-electrical Machinery, Textiles, Glass Ceramic Products

#### Public and Quasi-Public

Electrical Substation Hospital or Clinic

Methadone Treatment Facility Municipal or Government Building

Non-Profit or Governmental, Educational and Research Agencies

Park

Police or Fire Station

Principle Use Parking Garage or Lot Public Maintenance and Storage Garage University/College

Utility Provider

#### Residential

Hotel or Motel

#### **SPECIAL USES:**

#### **Industrial**

All Other Industrial Uses Recycling Center

#### **Public and Quasi-Public**

Church, Temple or Mosque Correctional Institution or Facility Water Treatment Plant

#### PLANNED UNIT DEVELOPMENT USES:

#### **Business - Miscellaneous**

Commercial Planned Unit Development Mixed-use Planned Unit Development

#### **Industrial**

Industrial Planned Unit Development

#### **CONDITIONAL USES:**

#### Business - Food Sales and Service

Bakery (Less than 2500 square feet) Café or Deli Fast-food Restaurant

Restaurant

Tavern or Night Club

#### <u>Business – Miscellaneous</u>

Construction Yard

Day Care Facility (non-home based) Veterinary Hospital – Large Animal

#### **Business - Transportation**

Airport

Air Freight Terminal

Heliport

Railroad Yard and Freight Terminal

#### **Business - Vehicular Sales and Service**

**Towing Service** 

#### **Public and Quasi-Public**

Institution of an Educational or Charitable Nature Radio or Television Tower and Station

#### **Industrial**

Electrical and Electronic Machinery, Equipment and Supplies Manufacturing

Household and Office Furniture Manufacturing Jewelry, Costume Jewelry, Novelties, Silverware and

Plated Ware Manufacturing and Processing Light Assembly and Manufacturing (*Greater than* 50,000 gross square feet)

Manufacturing and Processing of Athletic Equipment and Related Products

Manufacturing and Processing of Apparel and Related Finished Products Manufacturing

Mechanical Measuring and Controlling Instruments Manufacturing

Miscellaneous Finished Products Manufacturing Including Home Products, Canvas Products, Decorative Textiles, Luggage, Umbrellas and Similar Products

Motion Picture Production Studio

Motor Vehicles Parts and Accessories Manufacturing Musical Instruments and Allied Products

Manufacturing

Optical Instruments and Lenses Manufacturing Photographic Equipment and Supplies Manufacturing

#### **CONDITIONAL USES CONTINUED:**

#### **Industrial Continued**

Signs and Advertising Display Manufacturing Surgical, Medical, Dental and Mortuary Instruments and Supplies Manufacturing Watches, Clocks and Clockwork Operated Devices Manufacturing Wool, Cotton, Silk and Man-Made Fiber Manufacturing

## DEVELOPMENT REGULATIONS IN THE IN-1 DISTRICT

ZONE	MIN LOT SIZE (square feet)	MIN AVERAGE WIDTH (in feet)	MAX HEIGHT (in feet)	MAX FAR	MIN OSR	MIN FRONT YARD (in feet)	MIN SIDE YARD (in feet)	MIN REAR YARD (in feet)
IN-1	6,000	60	None*	2.00	None	15	5	10

FAR= FLOOR AREA RATIO OSR= OPEN SPACE RATIO

For more information on zoning in the City of Urbana call or visit:

# City of Urbana

#### **Community Development Services Department**

400 South Vine Street, Urbana, Illinois 61801 (217) 384-2440 phone / (217) 384-2367 fax www.urbanaillinois.us

<sup>\*</sup> In the IN-1 District, if the height of a building is two stories or exceeds 25 feet, the minimum side and rear yards shall be increased by three feet for each ten feet or fraction thereof over 25 feet in height.



# B-3 – GENERAL BUSINESS ZONING DISTRICT

## ZONING DESCRIPTION SHEET

According to Section IV-2 of the Zoning Ordinance, the purpose and intent of the B-3 Zoning District is as follows:

"The *B-3*, *General Business District* is intended to provide areas for a range of commercial uses wider than that of Neighborhood Business but at a lower intensity than Central Business, meeting the general business needs of the City."

Following is a list of the Permitted Uses, Special Uses, Planned Unit Development Uses and Conditional Uses in the B-3 District. Permitted Uses are allowed by right. Special Uses and Planned Unit Development Uses must be approved by the City Council. Conditional Uses must be approved by the Zoning Board of Appeals.

#### **PERMITTED USES:**

#### **Agriculture**

Farm Equipment Sales and Service Feed and Grain (Sales Only) Garden Shop Plant Nursery or Greenhouse Roadside Produce Sales Stand

#### **Business - Adult Entertainment**

Adult Entertainment Uses

#### **Business - Food Sales and Services**

Bakery (Less than 2,500 square feet)

Café or Deli

Confectionery Store

Convenience Store

Fast-Food Restaurant

Meat and Fish Market

Restaurant

Liquor Store

Supermarket or Grocery Store

Tavern or Night Club

#### **Business - Miscellaneous**

Auction Sales (Non-Animal)

Contractor Shop and Show Room (Carpentry,

Electrical, Exterminating, Upholstery, Sign

Painting, and Other Home Improvement Shops)

Lawn Care and Landscaping Service

Mail Order Business

Radio or TV Studio

Shopping Center - Convenience

Shopping Center – General

Wholesale Business

#### **Business - Personal Services**

Ambulance Service

Barber/ Beauty Shop

Dry Cleaning or Laundry Establishment

Health Club/ Fitness

Laundry and/or Dry Cleaning Pick-up

Massage Therapist

Medical Carrier Service

Mortuary

Pet Care/ Grooming

Self-Service Laundry

Shoe Repair Shop

Tailor and Pressing Shop

#### **Business - Professional and Financial Services**

Bank/ Savings and Loan Association

Check Cashing Service

Check Cashing Service

Copy and Printing Service

Packaging/ Mailing Service

Professional and Business Office

Vocational, Trade or Business School

## **Business - Transportation**

Motor Bus Station

Taxi Service

#### **Business - Vehicular Sales and Service**

Automobile Accessories (New)

Automobile, Truck, Trailer or Boat Sales or Rental

Automobile/ Truck Repair

Car Wash

Gasoline Station

Mobile Home Sales

#### PERMITTED USES CONTINUED:

**Business - Recreation** 

**Athletic Training Facility** 

**Bait Sales** 

**Bowling Alley** 

Dancing School

**Driving Range** 

Lodge or Private Club

Miniature Golf Course

Outdoor Commercial Recreation Enterprise (Except

Amusement Park)

Pool Hall

Private Indoor Recreational Development

Theater, Indoor

Public and Quasi-Public

**Electrical Substation** 

Hospital or Clinic

Institution of an Educational or Charitable Nature

Library, Museum or Gallery

Methadone Treatment Facility

Municipal or Government Building

Park

Police or Fire Station

Principle Use Parking Garage or Lot

Public Maintenance and Storage Garage

University/ College

**Utility Provider** 

Residential

Bed and Breakfast Inn

Bed and Breakfast Inn, Owner Occupied

Dwelling, Community Living Facility, Category II or

Category III

Dwelling, Home for Adjustment

Dwelling, Loft

Hotel or Motel

**Business - Retail Trade** 

Antique or Used Furniture Sales and Service

Appliance Sales and Service

Art and Craft Store and/or Studio

Bicycle Sales and Service

Building Material Sales (All Indoors Excluding

Concrete or Asphalt Mixing)

Clothing Store

Department Store

Drugstore

Electronic Sales and Services

**Florist** 

Hardware Store

Heating, Ventilating, Air Conditioning Sales and

Service

Jewelry Store

Monument Sales (Excluding Stone Cutting)

Music Store

Office Supplies/ Equipment Sales and Service

Pet Store

Photographic Studio and Equipment Sales and

Service

Shoe Store

**Sporting Goods** 

Stationery, Gifts, or Art Supplies

Tobacconist

Variety Store

Video Store

## **SPECIAL USES:**

#### Business - Vehicular Sales and Service

Towing Service

Truck Stop

Residential

Dwelling, Multifamily

#### **Public and Quasi-Public**

Church, Temple or Mosque

Correctional Institution or Facility

#### PLANNED UNIT DEVELOPMENT USES:

#### <u>Business – Miscellaneous</u>

Commercial Planned Unit Development

Mixed-Use Planned Unit Development

#### **CONDITIONAL USES:**

#### **Business - Miscellaneous**

Crematorium

Day Care Facility (Non-Home Based) Veterinary Hospital (Small Animal)

#### **Public and Quasi-Public**

Nonprofit or Governmental, Educational and Research Agencies Radio or Television Tower and Station

#### Residential

Home for the Aged Nursing Home

#### **Industrial**

Bookbinding

Confectionery Products Manufacturing and Packaging

Electronics and Related Accessories - Applied Research and Limited Manufacturing

Engineering, Laboratory, Scientific and Research Instruments Manufacturing

Motion Picture Production Studio

Printing and Publishing Plants for Newspapers, Periodicals, Books, Stationery, and Commercial Printing

Surgical, Medical, Dental and Mortuary Instruments and Supplies Manufacturing

#### DEVELOPMENT REGULATIONS IN THE B-3 DISTRICT

ZONE	MIN LOT SIZE (square feet)	MIN AVERAGE WIDTH (in feet)	MAX HEIGHT (in feet)	MAX FAR	MIN OSR	MIN FRONT YARD (in feet)	MIN SIDE YARD (in feet)	MIN REAR YARD (in feet)
B-3	6,000	60	None <sup>3</sup>	4.00	None	15	5	10

FAR= FLOOR AREA RATIO OSR= OPEN SPACE RATIO

**Footnote**<sup>3</sup> – In the AG, CRE, B-1, B-2, MOR and IN-1 Zoning Districts, and for residential uses in the B-3 and B-4 Districts, if the height of a building two stories or exceeds 25 feet, the minimum side and rear yards shall be increased as specified in Section VI-5.G.3 and Section VI-5.H.1, respectively. In the AG and CRE Districts, the maximum height specified in Table VI-3 shall not apply to farm buildings. However, the increased setbacks required in conjunction with additional height, as specified in Section VI-5, shall be required for all non-farm buildings.

For more information on zoning in the City of Urbana call or visit:

## City of Urbana

#### **Community Development Services Department**

400 South Vine Street, Urbana, Illinois 61801 (217) 384-2440 phone / (217) 384-2367 fax www.urbanaillinois.us



# Application for Zoning Map Amendment

# Plan Commission

# APPLICATION FEE - \$175.00

The Applicants are responsible for paying the cost of legal publication fees as well. The fees usually run from \$75.00 to \$125.00. The applicant is billed separately by the News-Gazette.

	te Request Filed 01-30-2014 Plan Case No. 2224-M-14 Paid - Check No. 3521 Amount \$175.00 Date 01-30-2014
	PLEASE PRINT OR TYPE THE FOLLOWING INFORMATION
1.	APPLICANT CONTACT INFORMATION
	Name of Applicant(s): RUDOLF A. FRASCA, MANAGING GENERAL PARTNERPhone: 217-344-9200
	Address (street/city/state/zip code): 906 AIRPORT RD., URBANA, IL 61802
	Email Address: TFRASCA@FRASCA.COM
	Property interest of Applicant(s) (Owner, Contract Buyer, etc.): OWNER
2.	OWNER INFORMATION
	Name of Owner(s): FRASCA ASSOCIATES Phone: 217-344-9200
	Address (street/city/state/zip code): 906 AIRPORT RD., URBANA, IL
	Email Address: TFRASCA@FRASCA.COM
	Is this property owned by a Land Trust?  Yes No If yes, please attach a list of all individuals holding an interest in said Trust.
3.	PROPERTY INFORMATION
	Address/Location of Subject Site: WILLOW ROAD
	PIN # of Location: PART OF 91-21-04-100-019
	Lot Size: 2.00
	Current Zoning Designation: IN: INDUSTRIAL
	Proposed Zoning Designation: B-3: BUSINESS
	Current Land Use (vacant, residence, grocery, factory, etc: AGRICULTURAL
	Proposed Land Use: COMMERCIAL

Present Comprehensive Plan Designation: REGIONAL BUSINESS

	How does this request conform to the Comprehensive Plan? YES  Legal Description: SEE ATTACHED						
4.	CONSULTANT INFORMATION						
	Name of Architect(s): Phone:						
	Address (street/city/state/zip code):						
	Email Address:						
	Name of Engineers(s): BRYAN BRADSHAW - BKB ENGINEERING Phone: 217-531-2971						
	Address (street/city/state/zip code): 301 N. NEIL ST., SUITE 400, CHAMPAIGN, IL 61820						
	Email Address: BBRADSHAW@BKBENG.COM						
	Name of Surveyor(s): BRYAN BRADSHAW - BKB ENGINEERING Phone:						
	217-531-2971						
	Address (street/city/state/zip code): 301 N. NEIL ST., SUITE 400, CHAMPAIGN, IL 61820						
	Email Address: BBRADSHAW@BKBENG.COM						
	Name of Professional Site Planner(s): Phone:						
	Address (street/city/state/zip code):						
	Email Address:						
	Name of Attorney(s): MATTHEW J. SCHWEIGHART Phone: 217-351-4040						
	Address (street/city/state/zip code): 411 W. UNIVERSITY AVE., CHAMPAIGN, IL 61820						
	Email Address: MJS@ERWINLAW.COM						
5.	REASONS FOR MAP AMENDMENT:						
	What error in the existing Zoning Map would be corrected by the Proposed Amendment?						
	PROPOSED B-3 ZONING IS IN CONFORMANCE WITH THE LAND USE MAP OF						
	THE 2005 COMPREHENSIVE PLAN.						
	What changed or changing conditions warrant the approval of this Map Amendment?						
	A PARKING LOT EXPANSION FOR AN ADJACENT INDOOR SOCCER						
	FACILITY IS PROPOSED FOR THE PROPERTY.						

* * * * * * * * * * * * * * * * * * *	
Explain why the subject property is suitable for	or the proposed zoning
ADEQUATE INFRASTRUCTURE EXIS	STS AT THE SITE. PROPOSED ZONING
AND USE IS CONSISTENT WITH SURR	OUNDING PROPERTIES.
What other circumstances justify the zoning n	nap amendment? PROPOSED ZONING
MATCHES EXISTING ZONING DISTRIC	CTS DIRECTLY SOUTH, EAST AND
WEST OF THE SUBJECT TRACT	
The second secon	
Time schedule for development (if applicable	). SPRING / SUMMER 2014
	.88
Additional exhibits submitted by the petitione	r. NONE
OTE: If additional space is needed to accurat ges to the application.	ely answer any question, please attach extra
ges to the application.	
submitting this application, you are granting	permission for City staff to post on the
operty a temporary yard sign announcing the	
ERTIFICATION BY THE APPLICANT	
	cation form or any attachment(s), document(s) or
	ny knowledge and belief, and that I am either the
operty owner or authorized to make this application	ation on the owner's behalf.
) //	122-14
	1-27-14
oplicant's Signature	Date

#### SOCCER PLANET SECOND SUBDIVISION

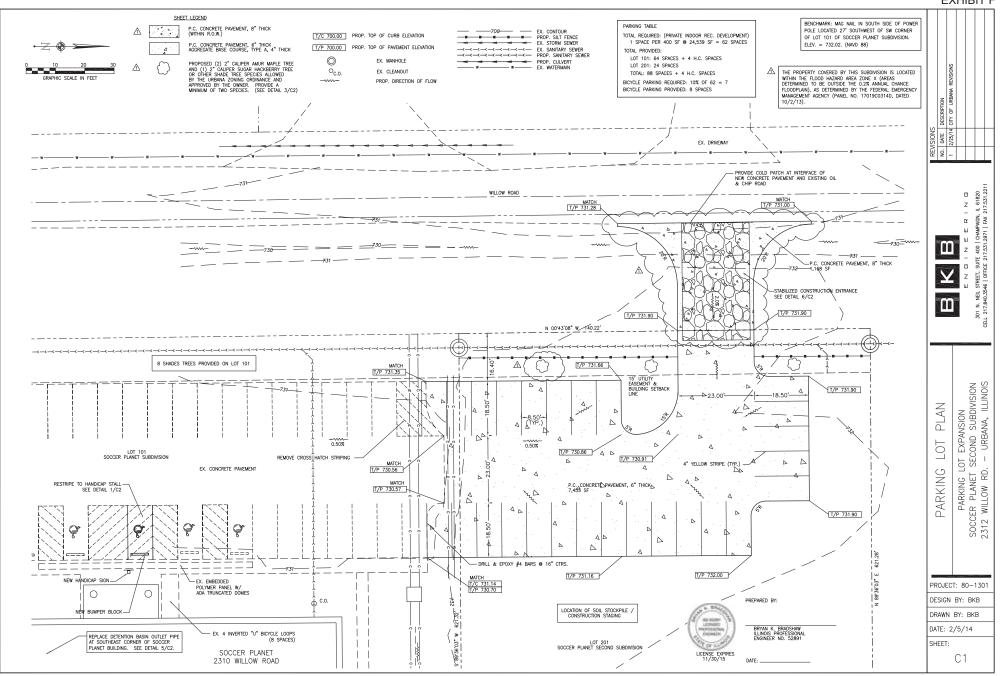
URBANA, ILLINOIS


#### LEGAL DESCRIPTION:

PART OF THE NORTHWEST QUARTER, SECTION 4, TOWNSHIP 19 NORTH, RANGE 9 EAST, THIRD P.M., CITY OF URBANA, CHAMPAIGN COUNTY, ILLINOIS, MORE PARTICULARLY DESCRIBED AS FOLLOWS:

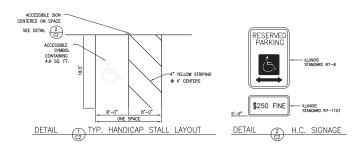
COMMENCING AT THE NORTHWEST CORNER OF SECTION 4, TOWNSHIP 19 NORTH, RANGE 9 EAST, THIRD P.M; THENCE SOUTH 00 DEGREES 43 MINUTES 08 SECONDS EAST ALONG THE WEST LINE OF THE NORTHWEST QUADRANT OF SAID SECTION 4 FOR A DISTANCE OF 1602.98 FEET TO THE POINT OF BEGINNING; THENCE NORTH 89 DEGREES 36 MINUTES 03 SECONDS EAST FOR A DISTANCE OF 621.28 FEET TO THE WEST LINE OF OUTLOT A OF O'BRIEN SUBDIVISION NO. 1 AS RECORDED AS DOCUMENT NO. 2004R36644 IN THE RECORDS OF THE CHAMPAIGN COUNTY, ILLINOIS RECORDER'S OFFICE; THENCE SOUTH 00 DEGREES 44 MINUTES 11 SECONDS EAST ALONG SAID WEST LINE OF OUTLOT A OF O'BRIEN SUBDIVISION NO. 1 FOR A DISTANCE OF 140.22 FEET TO THE NORTHEAST CORNER OF LOT 101 OF SOCCER PLANET SUBDIVISION AS RECORDED AS DOCUMENT NO. 2011R00460 IN THE RECORDS OF THE CHAMPAIGN COUNTY, ILLINOIS RECORDER'S OFFICE; THENCE SOUTH 89 DEGREES 36 MINUTES 03 SECONDS WEST ALONG THE NORTH LINE OF SAID SOCCER PLANET SUBDIVISION FOR A DISTANCE OF 621.32 FEET TO SAID WEST LINE OF THE NORTHWEST QUARTER OF SECTION 4; THENCE NORTH 00 DEGREES 43 MINUTES 08 SECONDS WEST ALONG SAID WEST LINE OF THE NORTHWEST QUARTER OF SECTION 4 FOR A DISTANCE OF 140.22 FEET TO THE POINT OF BEGINNING, CONTAINING 2.000 ACRES MORE OR LESS.

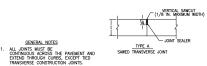
#### **EXHIBIT F**





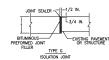
- 3. ACCESSIBLE SYMBOLS SHALL BE LARGE SIZE CONTAINING 4.6 SQ. FT. OF AREA EACH.
- 4. REFER TO PAVING PLAN FOR PLACEMENT OF ACCESSIBLE SIGNAGE. SIGNS SHALL BE CENTERED ON EACH 16' SPACE.
- 5. ACCESSIBLE SIGNS SHALL CONSIST OF ILLINOIS STANDARD SIGNS. R7-8 "ACCESSIBILITY SYMBOL" R7-I101 "\$250 FINE"
- 6. SLOPE OF ACCESSIBLE SPACES SHALL NOT EXCEED 2.00% IN ANY DIRECTION.





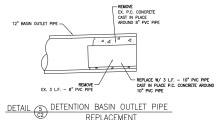
TRANSVERSE JOINT SPACING SHALL NOT EXCEED 12 FEET.









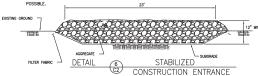



REPLACEMENT

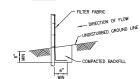
#### STABILIZED CONSTRUCTION ENTRANCE NOTES:

- 1. FILTER FABRIC SHALL MEET THE REQUIREMENTS OF MATERIAL SPECIFICATION 592 GEOTEXTILE, TABLE 1 OR 2, CLASS I, II OR IV AND SHALL BE PLACED OVER THE CLEARED AREA PRIOR TO THE PLACING OF ROCK.
- 2. ROCK SHALL MEET ONE OF THE FOLLOWING IDOT COARSE AGGREGATE GRADATIONS. CA-1, CA-2, CA-3, OR CA-4 AND BE PLACED ACCORDING TO CONSTRUCTION SPECIFICATION 25 ROCKFILL USING PLACEMENT METHOD 1 AND CLASS III COMPACTION.

3. ROADWAY SHALL FOLLOW THE CONTOUR OF THE NATURAL TERRAIN TO THE EXTENT



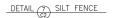





#### FABRIC ANCHOR DETAIL

#### NOTES:

- 1. TEMPORARY SEDIMENT FENCE SHALL BE INSTALLED PRIOR TO ANY GRADING WORK IN THE AREA TO BE PROTECTED. THEY SHALL BE MANTANED INTROLOMPHIC THE CONSTRUCTION PERIOD AND REMOVED IN CONJUNCTION INTROLOMPHIC TO CONTINUE AND THE AREA OF THE





#### GENERAL CONSTRUCTION NOTES:

- 1. ALL CONSTRUCTION SHALL BE IN ACCORDANCE WITH THE FOLLOWING STANDARDS: STANDARD SPECIFICATIONS FOR ROAD AND BRIDGE CONSTRUCTION IN LILIUMS (DOIS TRANDARDS SPECIFICATIONS), CITY OF URBANA, LILIUMS GROIMANCES, UCSD SANITARY SEWER STANDARDS AND STANDARD SPECIFICATIONS FOR WATER & SEWER MAIN CONSTRUCTION IN LILIUMS.
- 2. THE ENGINEER SHALL NOT BE RESPONSBILE FOR THE MEANS, METHODS, PROCEDURES, TECHNIQUES, OR SEQUENCES OF CONSTRUCTION, NOR SAFETY ON THE JOB SITE, NOR SHALL THE ENGINEER BE RESPONSBILE FOR THE CONTRACTORYS FAILURE TO CARRY OUT THE WORK IN ACCORDANCE WITH THE CONTRACT DOCUMENTS. MEITHER THE PROPESSIONAL ACTIVITIES OF THE RONDERET NOT THE PRESENCE OF THE CHONERE AT A CHEST SHALL RELEVE THE CONTRACTOR OF THEIR OBLIGATIONS, DUTIES, AND RESPONSBILITIES INCLUDING ANY HEALTH AND SAFETY PRECAUTIONS REQUIRED BY ANY REQUIROTY AGENCIES.
- 3. CONTACT JULIE FOR UTILITY LOCATIONS BEFORE PERFORMING ANY EXCAVATIONS WITHIN RIGHT-OF-WAY OR EASEMENTS (1-800-892-0123).
- 4. WHENEVER CONSTRUCTION OPERATIONS ENCROACH ON THE CITY RIGHT-OF-WAY, TRAFFIC CONTROL SHALL BE PROVIDED IN ACCORDANCE WITH LOCAL AND STATE STANDARDS TO THE SATISFACTION OF THE CITY OF URBANA.
- 5. NO MATERIALS OR EQUIPMENT SHALL BE STORED OR STOCKPILED WITHIN PUBLIC RIGHT-OF-WAY OR ON ADJACENT LOTS
- ⚠ 6. ALL FIELD TILES, DRAINS AND UTILITIES CUT DURING CONSTRUCTION SHALL BE REPLACED OR REPOUTED AT THE DIRECTION OF THE ENGINEER OR THE OTH OF URBANA. ALL DRAINGE FACILITIES WHICH ARE REPORTED OR DIAMORED DURING CONSTRUCTION SHALL BE RESTORED AS REARY AS POSSIBLE TO THEIR ORDINAL STATE BY THE CONTRACTION, EXCEPT THAT ALL REPORT ILLES SHALL BE CONNECTED TO THE STORM SERIES STROM WERE NECESSARY FOR PROTECTION OF UNPOXIMENTS OR PREVIOUS OF THE OWN THOO DOMAGE. IT SHALL BE THE RESPONSIBILITY OF THE CONTRACTION TO NOTION THE KONNECTE OF ALL SERVED LIKES AND TO REPLACE OR REQUIRED PROMOTELY AND ADDRESS OTTO THE CONTRACTION TO NOTION THE KONNECTE OF ALL SERVED LIKES AND TO REPLACE OR REQUIRED PROMOTELY AND ADDRESS OTTO THE CONTRACTION.

#### PAVING CONSTRUCTION NOTES:

- PAVEMENT SHALL BE CONSTRUCTED IN ACCORDANCE WITH THE PLANS, THE "STANDARD SPECIFICATIONS FOR ROAD AND BRIDGE CONSTRUCTION" IN ILLINOIS, LATEST EDITION AND CITY OF URBANA ORDINANCES.
- 2. PARKING LOT PAVEMENT SHALL BE PORTLAND CEMENT CONCRETE PAVEMENT, CLASS PV, 6" THICK OVER AGGREGATE BASE COURSE TYPE A, 4" THICK.
- 3 CONTRACTOR TO PROVIDE PROPOSED PCC JOINTING PATTERN TO OWNER FOR APPROVAL PRIOR TO CONSTRUCTION 12' X 12' MAX

#### EROSION CONTROL NOTES:

- INSTALL SLT FLETE FABRIC AS NOTED ON THE FLANS. EROSON CONTROL MEASURES SHALL BE INSPECTED WEEKLY AND ANY NOTED DEFICIENCES
  SHALL BE REPARED IMMEDIATELY. EROSON CONTROL MEASURES SHALL ALSO BE INSPECTED AFTER ANY SIGNIFICANT RAIN EVENT (1/2 INCH
  ACCUMULATION WHITHIN A 24 HOUR FERROD) AND NOTED DEFICIENCES REPARED IMMEDIATELY.
- SEEDING SHALL TAKE PLACE AS SOON AS FINISH GRADING OPERATIONS ARE COMPLETE, UNLESS DIRECTED OTHERWISE BY THE ENGINEER. ALL STRIPPED AREAS NOT ANTICIPATED TO HAVE CONSTRUCTION TAKE PLACE WITHIN 30 DAYS SHALL BE SEEDED IMMEDIATELY, WEATHER AND SOIL CONDITIONS PERMITTING.
- 3. ALL DISTURBED AREAS SHALL BE SEEDED WITH CLASS 1B SEED MIXTURE OR EQUAL IN ACCORDANCE WITH SECTION 250 OF THE IDOT STANDARD SPECIFICATIONS. STRAM MULCH SHALL BE APPLIED TO ALL SEEDE AREAS ACCORDING TO METHOD 2, PROCEDURE 2 OF ARTICLE 251.03 OF THE IDOT STANDARD SPECIFICATIONS. MULCH METHOD 2, PROFEDURE 2 SHALL BE APPLIED AT THE RATE OF 2 TONIS PER ADMINISTRATION.

- THE CONTRACTOR SHALL BE RESPONSIBLE FOR GRADING INCLUDING EXCAVATION, EMBANKMENT AND BACKFILLING AS NECESSARY TO CONSTRUCT ALL PAVEMENT TO THE ELEVATIONS SHOWN ON THE PLANS.
- 2. THE CONTRACTOR SHALL BE HELD RESPONSIBLE FOR ANY DAMAGE DONE TO EXISTING STORM OR SANITARY MANHOLES OR OTHER EXISTING UTILITIES DURING GRADING.
- 3. ALL TRENCHING OPERATIONS WITHIN A PREPARED SUBGRADE SHALL BE BACKFILLED IN SUCH A MANNER THAT THE SUBGRADE WILL REMAIN IN THE CONDITION EXISTING BEFORE CONSTRUCTION OPERATIONS BEGAIN. THE CONTRACTOR WILL BE HELD LIABLE FOR THE COST OF ANY GRADING OPERATIONS DECESSARY TO CORRECT FAULTY BACKFILLING OR CLEAVUP PROCEDURES.
- EXISTING VEGETATION AND TOPSOIL SHALL BE REMOVED AND STOCKPILED AS DIRECTED BY THE OWNER'S REPRESENTATIVE. REMOVAL SHALL BE TO A DEPTH AS NEEDED TO REMOVE ALL ORGANIC MATERIAL.
- SUBGRADE WITHIN THE PROPOSED PAVEMENT AND BUILDING SITE AREAS SHALL BE COMPACTED TO NOT LESS THAN 95% OF THE STANDARD LABORATORY DENSITY IN ACCORDANCE WITH SECTION 205 OF THE STANDARD SPECIFICATIONS.
- LANDSCAPED AREAS SHALL RECEIVE A MINIMUM OF 6 INCHES OF TOPSOIL IN EMBANKMENT AREAS. EXCAVATION AREAS SHALL BE UNDERCUT 6 INCHES IN LANDSCAPED AREAS TO ACCOMMODATE 6 INCHES OF TOPSOIL TO FINISH GRADE.

DATE 2/25/14 원 양 -

> O Z CHAMPAIGN, 2971 | FAX Œ lil



 $\mathbf{m}$ 

S

لنآ

NOT

 $\approx$ 

S

LOT EXPANSION T SECOND SUBDIVISION (D. – URBANA, ILLINOIS

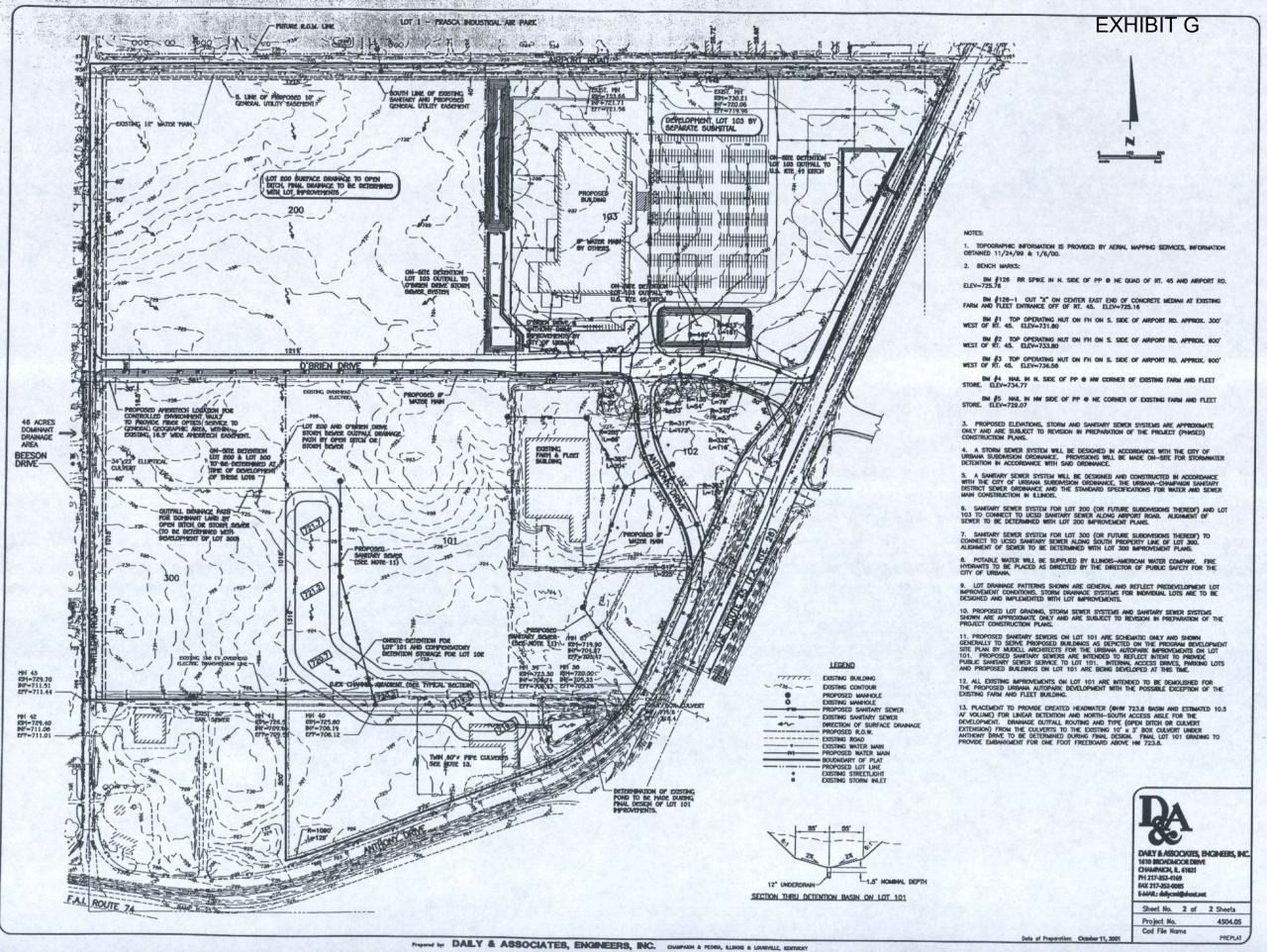
 $\exists$ PARKING LC SOCCER PLANET S 2312 WILLOW RD.  $\overline{\Box}$  $\overline{S}$ 

PROJECT: 80-1301

DESIGN BY: BKB DRAWN BY: BKB

DATE: 2/5/14 SHEET:

C2



**FINAL PLAT SOCCER PLANET SECOND SUBDIVISION** AN ADDITION TO THE CITY OF URBANA. **CHAMPAIGN COUNTY. ILLINOIS** PART OF NW 1/4, SEC. 4, T. 19 N., R. 9 E., 3rd. P.M. - 3/8" IRON PIPE FOUND GRAPHIC SCALE IN FEET 1/2" IRON PIPE FOLIND URBANA HORIZONTAL CONTROL STATION NO. 11 LEGEND BOUNDARY OF PLAT SECTION LINE FOUND IRON PIN W/ CAP #2014 -- EX. LOT LINE NW CORNER, OUTLOT A OF O'BRIEN SUBDIVISION NO. 1 - -- EX. RIGHT-OF-WAY LINE - -- PROP. RIGHT-OF-WAY LINE POINT OF COMMENCEMENT PUBLIC UTILITY AND DRAINAGE IRON PIPE FOLIND OVER STONE 16" DEEP © NW CORNER, SEC. 4, T.19N., R.9E., 3RD P.M.
PER PLAT OF SURVEY BY IPLS 1470 EX. CENTERLINE DATED MARCH 22, 1965 5/8" IRON PIN SET W/CAP 3738 POINT OF BEGINNING WEST LINE: SET CONCRETE MONUMENT NW 1/4, SEC. 4 W/IRON PIN & CAP 3738 N 89°36'03" E 621.28 MONIMENT FOUND © WILLOW ROAD 581.28 IRON PIN / PIPE FOUND О IRON PIN / PIPE FOUND IN CONCRETE RECORD BEARING / DIMENSION WEST LINE OUTLOT A OF O'BRIEN -LOT 201 1.871 ACRES 00.43'08" PROP. 15' LITHINY FASEMENT ALL BEARINGS ARE BASED ON THE NORTH LINE OF LOT 101 OF SOCCER PLANET SUBDIVISION. FRONT YARD, REAR YARD AND SIDE YARD SETBACKS FOR ALL LOTS WITHIN URBANA, ILLINOIS ZONING ORDINANCE.

THE SITE LIES WITHIN THE SALINE BRANCH DRAINAGE DISTRICT.

THE SUBDIVISION IS LOCATED WITHIN THE CORPORATE LIMITS OF THE CITY S 89°36'03" W 621.32' (S 89°36'03" W 621.32' FOUND IRON PIN SET W/ 3738 CAP FOUND IRON PIN SET IN CONCRETE W/ 3738 CAP NW CORNER, LOT 101 OF SOCCER PLANET SUBDIVI FOUND 0.07' EAST OF CORNER FOUND 0.09' SOUTH OF CORNER 1700350009B, DATED JANUARY 16, 1981).
NO PART OF THE AREA COVERED BY THIS PLAT IS SITUATED WITHIN 500
FEET OF A WATERCOURSE SERVING A TRIBUTARY AREA OF 640 ACRES OR

- ALL ZONING DISTRICTS SHALL BE IN ACCORDANCE WITH THE CITY OF
- OF LIRRANA ILLINOIS THE PROPERTY COVERED BY THIS SUBDIVISION IS LOCATED WITHIN THE
- FLOOD HAZARD AREA ZONE C (AREA OF MINIMAL FLOODING), AS DETERMINED BY THE FEDERAL EMERGENCY MANAGEMENT AGENCY (PANEL NO.
- ILLINOIS POWER EASEMENT OF UNDETERMINED WIDTH OVER AND ACROSS THE NORTH HALF OF SW1/4, NW 1/4 OF SECTION 4. RECORDED 1/23/53 IN BOOK 472, PAGE 380.
- FIELDWORK FOR THIS SUBDIVISION WAS PERFORMED IN JANUARY 2014. SIDEWALK DEFERRAL: PROPERTY OWNER(S) SHALL INSTALL SIDEWALKS ON THE PUBLIC RIGHT-OF-WAY ADJACENT TO THE SUBJECT PROPERTY AT THE THEN OWNER(S) EXPENSE WITHIN SIX MONTHS OF PASSAGE OF A RESOLUTION BY THE URBANA CITY COUNCIL TO DO SO. IF THE THEN OWNER(S) DO NOT INSTALL THE SIDEWALKS WHEN REQUESTED, THE CITY OF URBANA HAS THE AUTHORITY TO CONSTRUCT THE SIDEWALKS AND CHARGE

PRESENTED FOR RECORDING BY:

CITY OF URBANA 400 S. VINE ST. URBANA, ILLINOIS 61801

RETURN TO:

BKB ENGINEERING, INC. 301 N. NEIL ST., SUITE 400 CHAMPAIGN, IL 61820 (217) 531-2211 FAX

274.58' 274.67') 00'44'11"  $\infty \infty$ OUTLOT IEN SUBDIV SOC #2004 240.00' IOT 101 240.00') FX. 15' UTILITY FASEMENT шш ≥≥ 00'44'11" დდ FOUND IRON PIN W/ "ALTECH CORP. 02" CAP-Izz NE CORNER, LOT 2 OF MICHELLE'S THE THEN OWNER(S) FOR THE CONSTRUCTION. IT IS AGREED THAT THIS OBLIGATION SHALL BE A COVENANT RUNNING WITH THE LAND. FOUND IRON PIN SET IN CONCRETE NW CORNER LOT 2 OF MICHELLE'S S 89"36'03" W 581 39" DRAINAGE STATEMENT TO THE BEST OF OUR KNOWLEDGE AND BELIEF PROVISIONS HAVE BEEN MADE FOR THE COLLECTION AND DIVERSION OF SURFACE WATERS INTO PUBLIC AREAS, OR DRAINS WHICH THE SUBDIVIDER HAS A RIGHT TO USE, AND THAT SUCH SURFACE WATERS ARE PLANNED FOR IN ACCORDANCE WITH GENERALLY ACCEPTED ENGINEERING PRACTICES SO AS TO REDUCE THE LIKELIHOOD OF DAMAGE TO THE ADJOINING PROPERTY BECAUSE OF THE CONSTRUCTION OF THE SUBDIVISION. 062-052891 LICENSED BRYAN K. BRADSHAW ILLINOIS LICENSED PROFESSIONAL ENGINEER NO. 52891 LICENSE EXPIRES

RUDOLF A. FRASCA, MANAGING GENERAL PARTNER

OWNER / SUBDIVIDER:

FRASCA ASSOCIATES RUDOLF A. FRASCA, MANAGING GENERAL PARTNER 906 AIRPORT RD. URBANA, IL 61802

FINGINEER/SURVEYOR:

BKB ENGINEERING, INC. CHAMPAIGN, IL 61820 (217) 531-2971 OFFICE (217) 531-2211 FAX PROFESSIONAL DESIGN FIRM NO. 184,005483

**FXHIBIT** H

STATE OF ILLINOIS S.S.

I, BRYAN K. BRADSHAW, ILLINOIS PROFESSIONAL LAND SURVEYOR NUMBER 3738 DO HEREBY CERTIFY THAT AT THE REQUEST OF FRASCA ASSOCIATES, I HAVE SURVEYED AND SUBDIMDED THE HEREIMAFTER DESCRIBED TRACT OF LAND INTO LOTS AS SHOWN ON THE ATTACHED PLAT. SAID PLAT IS A TRUE REPRESENTATION OF SAID SUBDIMISION, WHICH IS ATTACHED PLAT. SAID PLAT IS A TRUE REPRESENTATION OF SAID SUBDIVISION, WHICH IS HEREINAFTER TO BE KNOWN AS "SOCCER PLANET SECOND SUBDIVISION". THE SCALE ON THE PLAT ARE IN FEET AND DECIMAL PARTS OF FEET. SUBDIVISION AND LOT CORNERS HAVE BEEN MONUMENTED AS SHOWN ON ATTACHED PLAT. I FURTHER CERTIFY THIS PROFESSIONAL SERVICE CONFORMS TO THE CURRENT ILLINOIS MINIMUM STANDARDS FOR A BOUNDARY SURVEY. THE PROPERTY TO BE SUBDIVIDED AND PLATTED IS DESCRIBED AS FOLLOWS:

PART OF THE NORTHWEST QUARTER, SECTION 4, TOWNSHIP 19 NORTH, RANGE 9 EAST, THIRD P.M., CITY OF URBANA, CHAMPAIGN COUNTY, ILLINOIS, MORE PARTICULARLY

COMMENCING AT THE NORTHWEST CORNER OF SECTION 4, TOWNSHIP 19 NORTH, RANGE 9 EAST, THIRD P.M; THENCE SOUTH 00 DEGREES 43 MINUTES 08 SECONDS EAST ALONG THE WEST LINE OF THE NORTHWEST QUADRANT OF SAID SECTION 4 FOR A DISTANCE OF 1602.98 FEET TO THE POINT OF BEGINNING; THENCE NORTH 89 DEGREES 36 MINUTES 03 SECONDS EAST FOR A DISTANCE OF 621.28 FEET TO THE WEST LINE OF OUTLOT A OF 0'BRIEN SUBDIVISION NO. 1 AS RECORDED AS DOCUMENT NO. 2004R36644 IN THE RECORDS OF THE CHAMPAIGN COUNTY, ILLINOIS RECORDER'S OFFICE; THENCE SOUTH OO DEGREES 44 MINUTES 11 SECONDS EAST ALONG SAID WEST LINE OF OUTLOT A OF O'BRIEN SUBDIVISION NO. 1 FOR A DISTANCE OF 140.22 FEET TO THE NORTHEAST CORNER OF LOT 101 OF SOCCER PLANET SUBDIVISION AS RECORDED AS DOCUMENT NO. 2011R00460 IN THE RECORDS OF THE CHAMPAIGN COUNTY, ILLINOIS RECORDER'S OFFICE; THENCE SOUTH 89 DEGREES 36 MINUTES 03 SECONDS WEST ALONG THE NORTH LINE OF SAID SOCCER PLANET SUBDIVISION FOR A DISTANCE OF 621.32 FEET TO SAID WEST LINE OF THE NORTHWEST QUARTER OF SECTION 4; THENCE NORTH 00 DEGREES 43 MINUTES 08 SECONDS WEST ALONG SAID WEST LINE OF THE NORTHWEST QUARTER OF SECTION 4 FOR A DISTANCE OF 140.22 FEET TO THE POINT OF BEGINNING, CONTAINING 2,000 ACRES MORE OR LESS.

SIGNED AND SEALED THIS	DAY OF	, 2014
TOWN IS DOING WILL		BRYAN K
BRYAN K. BRADSHAW ILLINOIS PROFESSIONAL LAND SURVEYOR NUMBER 3738		BARDSHAW OS-SOSTAS CHAMPAIGN LLINOIS CHAMPAIGN LLINOIS CHAMPAIGN LLINOIS CHAMPAIGN LLINOIS EXPIRES 11/30/14

APPROVED BY: THE URBANA PLAN COMMISSION OF THE CITY

ATE: CHAIRPERSON:	
PPROVED BY: THE CITY COUNCIL OF THE CITY OF URBANA, LINOIS, IN ACCORDANCE WITH ORDINANCE NO.	
ATE: BY:	
MAYOR	

CITY CLERK

THIS PLAT IS VALID FOR 180 DAYS FROM

#### MINUTES OF A REGULAR MEETING

#### **URBANA PLAN COMMISSION**

**DRAFT** 

**DATE:** March 6, 2014

TIME: 7:30 P.M.

PLACE: Urbana City Building

Council Chambers 400 South Vine Street Urbana, IL 61801

**MEMBER PRESENT:** Carey Hawkins-Ash, Maria Byndom, Andrew Fell, Tyler Fitch,

Dannie Otto, Marilyn Upah-Bant

**MEMBERS EXCUSED:** Lew Hopkins, Bernadine Stake

**STAFF PRESENT:** Jeff Engstrom, Planner II; Teri Andel, Planning Administrative

Assistant

**OTHERS PRESENT:** Graham Berry, Jason Cee, Jeehee Choi, Bernard and Judith

Huelsbusch, Hyun Kyn Kim, Jimmy Kim, Young Jae Kim, Carol

McKusick, Jinwoo Seo, Chris Szmurlo

#### **NEW PUBLIC HEARINGS**

Plan Case No. 2224-M-14: A request by Rudolf A. Frasca to rezone a parcel, approximately 1.871 acres, located north of Anthony Drive and east of Willow Road from IN-1, Light Industrial/Office Zoning District, to B-3, General Business Zoning District.

Chair Fitch opened this case. Jeff Engstrom, Planner II, presented this case to the Plan Commission. He explained that the petitioner has also submitted a final plat for the proposed area. Since the final plat is in general conformance with the preliminary plat that was previously approved on December 17, 2001, it will go directly to the City Council for approval. He noted the zoning, existing land uses and future land use designations of the proposed site and of the adjacent properties. He talked about how Goals 15.0, 25.0 and 31.0 of the 2005 Comprehensive Plan are relevant to the proposed rezoning. He discussed the details of the rezoning and reviewed the La Salle National Bank criteria that pertain to the case. He read the options of the Plan Commission and presented staff's recommendation.

Chair Fitch asked if the Plan Commission had any questions for City staff.

Mr. Otto pointed out the reference on Page 3 of the written staff report dated February 28, 2014 for Soccer Planet to possibly add another soccer field in the future. Would this be another indoor

soccer field? Would an outdoor soccer field be permitted in the B-3 Zoning District? Mr. Engstrom replied that either indoor or outdoor fields would be allowed in the B-3 Zoning District.

There were no further questions for City staff. Chair Fitch reviewed the procedures for a public hearing. He, then, opened the hearing up for public comment and/or questions and invited the petitioner to speak.

Graham Berry, representative for the petitioner, spoke about Soccer Planet and their need for additional parking for their current use. Although they currently have an arrangement with Creative Thermal Solutions, a neighboring business, to use their parking lots after business hours, the Soccer Planet is seeking to rezone a portion of land to their immediate north to expand their own parking lot. They have no short term plans to expand the facility. If they did, he feels it would be to add an outdoor field for summer camps. Their long term goal would be to add another indoor building.

There was no further audience input, so Chair Fitch closed the audience input portion of the hearing and opened it up for Plan Commission discussion and/or motion(s).

Mr. Ash moved that the Plan Commission forward Plan Case No. 2224-M-14 to the City Council with a recommendation for approval. Ms. Upah-Bant seconded the motion. With there being no discussion on the motion, roll call was as follows:

Ms. Byndom	-	Yes	Mr. Fell	-	Yes
Mr. Fitch	-	Yes	Mr. Otto	-	Yes
Ms. Upah-Bant	_	Yes	Mr. Ash	_	Yes

The motion passed by unanimous vote. Mr. Engstrom noted that this case would be forwarded to City Council on March 17, 2014.